# Ensuring consistency of tools dedicated to biodiversity and ecosystem services: case studies

Emilie Pecheur, Laura Maebe & Julien Piqueray

Presentation for the ALTER-Net conference

Nature and society: synergies, conflicts, trade-offs

4 May 2017













# Bromus grossus in Europe





→ Annual grass adapted to Spelt Wheat

**Endemic to Central Europe** 



- 80 % during the last 50 years



Habitats Directive: Annexe II



In Belgium (Wallonia): thought to be extinct in early 2000's

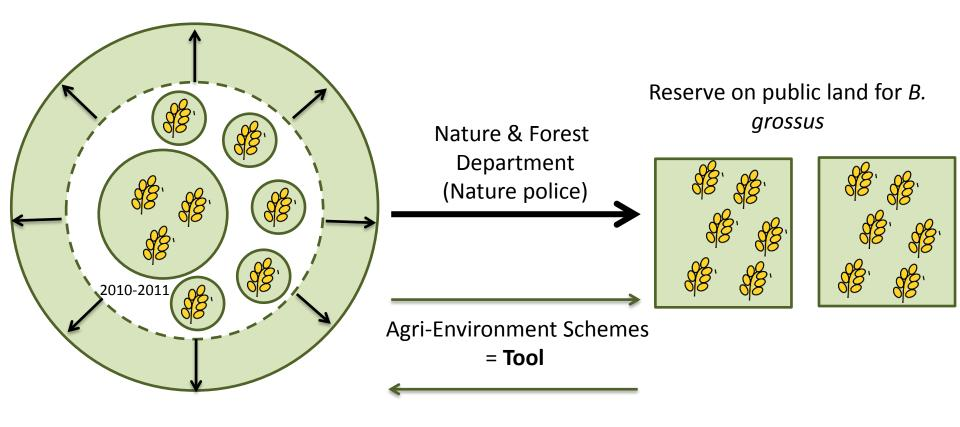


New stations found in 2010-11

=

Starting point for larger conservation plan

# Bromus grossus: conservation plan



# Bromus grossus: synthesis



- ☐ Existing network between farmers and local advisors (Agri-Environment Schemes AES)
- = Reactivity & Communication

- ☐ Linked to administration/nature police and LIFE project
- = Strengthening

- Adaptation of existing tools under AES
- = Dissemination



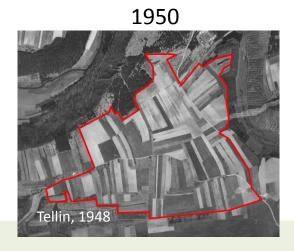
- ☐ Legislation
- Protected species : derogation
- European directive for seed : exception for scientific purpose

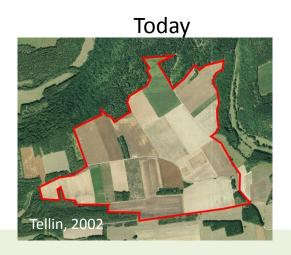
- Access to land
- Arable land €€€ (between 30 -70.000€/ha)
- Administrative drags

# Landscape multifunctionality



Through years, rural landscape has changed...



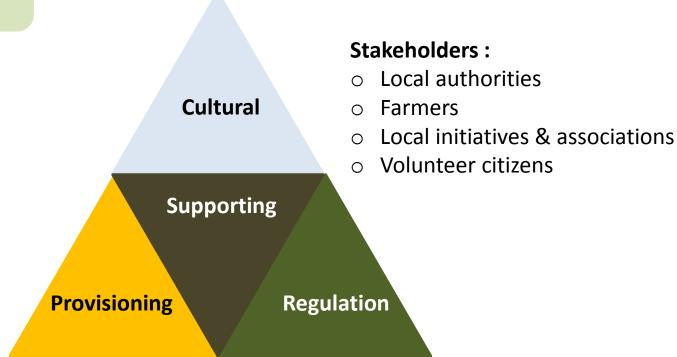


**Context**: for a land consolidation plan landscape multifunctionality

**Objective**: creating a general tool using ecosystem services (ES) as a framework

# Landscape multifunctionality – key steps

1° Selection of stakeholders according to ES categories



# Landscape multifunctionality – key steps

1° Selection of stakeholders according to ES categories





Support to agricultural production

2° Identifying 5 priority ES



Water protection



**Erosion prevention** 



Preservation of habitats for biodiversity





Leisure areas

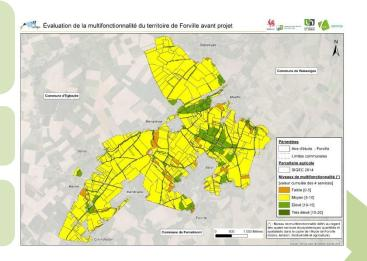
# Landscape multifunctionality – key steps

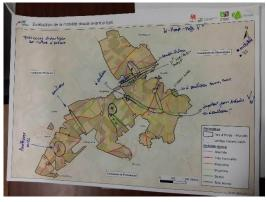
1° Selection of stakeholders according to ES categories

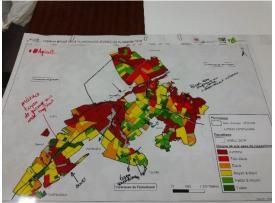
2° Identifying 5 priority ES

3° Multifunctional diagnosis of land area

4° Co-construction of landuse plans







# Landscape multifunctionality – key steps

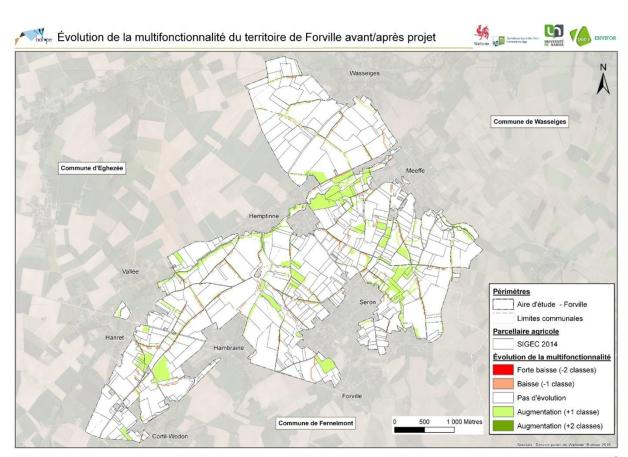
1° Selection of stakeholders according to ES categories

2° Identifying 5 priority ES

3° Multifunctional diagnosis of land area

4° Co-construction of landuse plans

5° Impact evaluation over economic, socio-cultural and environmental components



# Landscape multifunctionality: synthesis



- ☐ Ecosystem services = common language, beyond usual conflicts
- = Communication

- ☐ Large diversity of stakeholders
- + citizen involvement
- = Strengthening
- ☐ Framework and analysis grid = sharable tools
- = Dissemination



- ☐ Required management
- Trained team to supervise all the project
- Involvement of local authorities

- ☐ Hierarchy of ecosystem services
- Purpose of the land consolidation
- Stakeholders' knowledge and point of view

# Key steps for success

1 Reactivity

Local partners

Existing networks

3 Project consolidation

Autorities endorsement

Stakeholders involvement

2 Communication

Shared concepts

\_\_\_\_ Local partners

4 Tool creation and sharing

Broadening project (partners + targets)

--> Collaboration



Thank you

for your

attention!